

General Plan Project

- General Plan/Local Coastal Plan
- Environmental Impact Report
- Housing Element



Introductions

- Name
- Any affiliations
- Why you wanted to be on the General Plan Outreach Committee and involved in the General Plan.



Subjects of the General Plan

- Land Use and Community Development
- Parks and Recreation
- Coastal Plan and Access
- Circulation
- Housing
- Conservation and Environmental Protection
- Noise
- Economic Development
- Hazards Protection

Examples of General Plan Issues

- Commercial Services in the community stores, restaurants, personal services.
- Bluffs and Hillsides Development, Open Space, Public Access
- Roadway Improvements
- Trail System
- Coastal Access
- Public Facilities Needed
- Sustainability Policies



Approach to the General Plan

- Build consensus about community goals
- Provide data to guide policies, e.g.
 - Biological Resources
 - Potential Retail Sites
- Establish policies that can guide decisions
- State what the City plans to do
 - Zoning and Development Regulations
 - Capital Improvements
 - Economic Development Programs
 - Joint Initiatives with Other Agencies

Pacifica Aerial Photo



Pacifica Coast













Residential Neighborhoods







Stores and Services













Environmental Resources and Open Space









Public Services and Public Facilities



DYETT & BHATIA Urban and Regional Planners

Sustainabilit

- Land Use and Transportation
- Green Buildings
- City as a Model e.g. Transportation Fleet, Solar Energy, Construction Practices
- Energy Efficiency
- Recycled Water





DYETT & BHATIA Urban and Regional Planners

Recent Home Remodels













Larger Residential Development Sites Limited

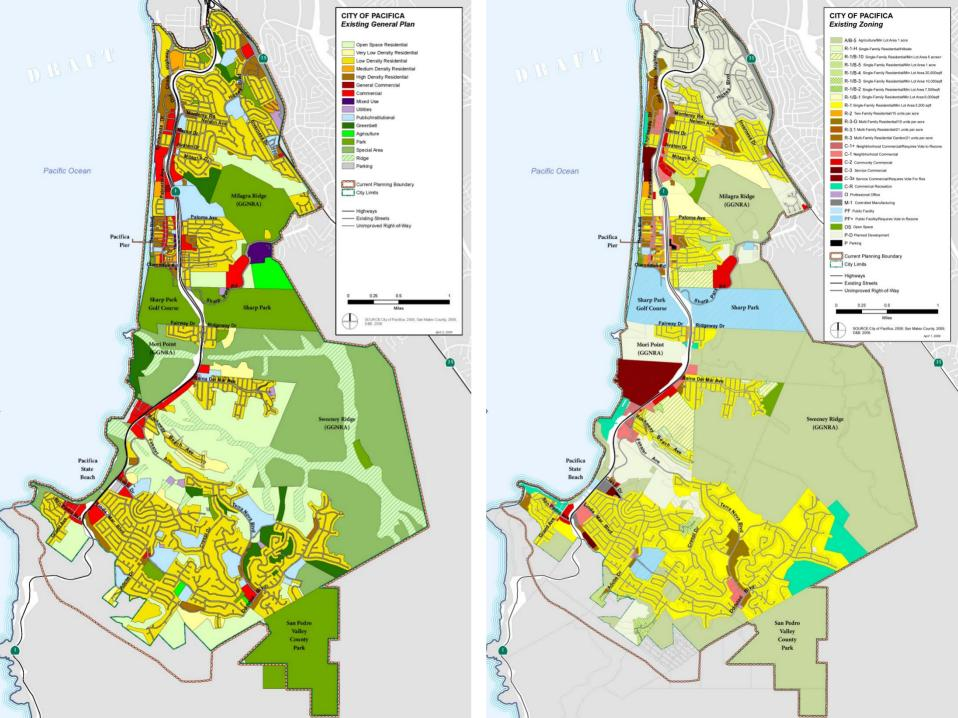


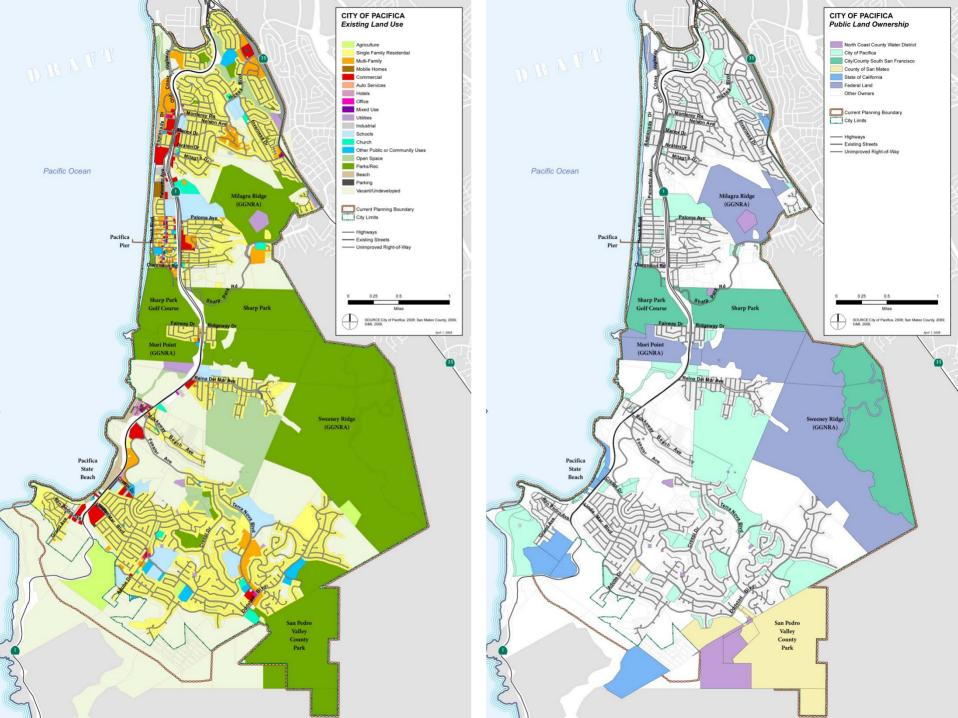




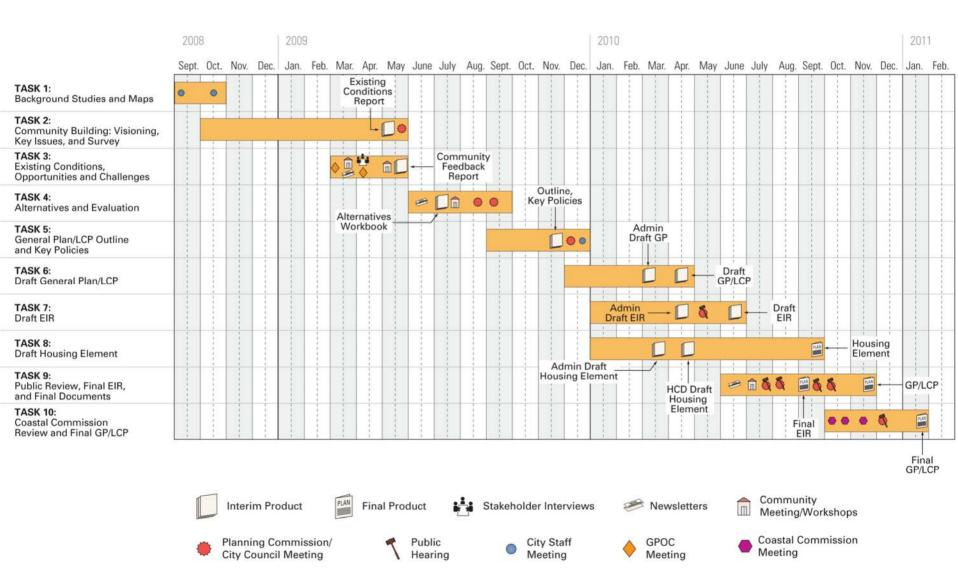


TT & BHATIA and Regional Planners









April 2, 2009



Process and Schedule of the General Plan Effort

- Community Vision and Identification of Key Issues
- Analysis of Existing Conditions, Opportunities, and Challenges
- Evaluation of Alternatives
- General Plan Outline and Key Policies
- Draft General Plan and Draft EIR
- Draft Housing Element
- Public Review and Final EIR
- Coastal Commission Review and Final GP/LCP



Roles and Responsibilities of the General Plan Outreach Committee

- 1. Bringing members of the community to the Community Forums
- 2. Helping to plan the first two Community Forums
- 3. Attending all five community workshops
- 4. Raising awareness in the community about the Forums and the General Plan process



Process and Schedule of the General Plan Effort

- Community Vision and Identification of Key Issues
- Analysis of Existing Conditions, Opportunities, and Challenges
- Evaluation of Alternatives
- General Plan Outline and Key Policies
- Draft General Plan and Draft EIR
- Draft Housing Element
- Public Review and Final EIR
- Coastal Commission Review and Final GP/LCP

Community Outreach for the General Plan Effort

- Newsletters
- Community Survey
- Media and Press Releases
- Website Information and Updates
- Community Forums (2)
- Community Interviews
- Planning Commission/City Council Sessions (2)
- Community Workshops
- Public Hearings (PC and City Council)
- Public Hearings (Coastal Commission)

Interactive with the Community



Urban and Regional Planners

Community Interviews

- Small groups
- Informal, Candid Discussion
- Quickly assess perspectives and get feedback



General Plan Outreach Committee

- Community Outreach
- Attend community meetings and facilitate small group discussions
- Help build consensus within the community



CITIES

and Envienmental Prosperity

SAN DIEGO

Engaging Public Workshops



hat is Pomona – Iture and Identity mo es Pomona – SPECIAL EDITION Itura e identidad



Structured to engage the community and obtain meaningful feedback that moves the process forward

> DYETT & BHATIA Urban and Regional Planners

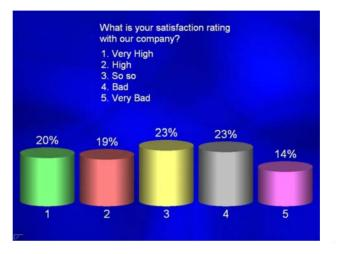
Getting Beyond Divisive Debates





Electronic Polling

- CSI Conference
 Systems
- Multiple Keypads
- Technician
- Projection of Results
- Printout of Results







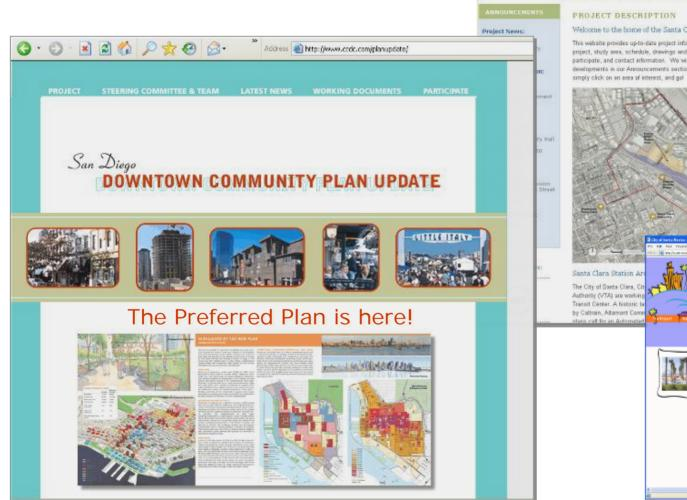


City Council and Planning Commission



- Four Study Sessions
- Four Public Hearings

City **Website**



2.40

HE BROIECT

Santo Flare Station Arms Blan - Marila Fire See. Go Bookmarks Jook Halp . 0 a Q. 🔝 😭 🗋 http://santaclarwaap.com/ HOW TO LINKS & RESOURCES WORKING DOCUMENTS In Distance in the second second SANTA CLARA STATION AREA PL Welcome to the home of the Santa Clara Station Area Plan project! This website provides up-to-date project information, including a description of the project, study area, schedule, drawings and studies completed so far, ways to participate, and contact information. We will also keep you informed of new developments in our Announcements section. To explore the project in greater detail, - 🖬 an M SHAPE THE EUTURE state they define 10% of the solution INTO A STREET AND A REAL PROPERTY OF THE WAY A collected for i da fasta da sera da se with a service of the \sim

Newsletters and Citywide Mail-in Survey





INTRODUCTION TO THE GENERAL PLAN UPDATE

The State of California requires every city and county to have a comprehensive General Plan. The General Plan addresses land us ising, transportation, public services, environmental quality, and economic viability. Perhaps most importantly, the General Plan guides decisions about land development over the long term (typically 20 years). Preparation of the plan is not just a legal formality – it is an opportunity to shape the City's future!

As part of the General Plan update, the City is considering different land development concepts for specific areas identified as having potential for future reuse or intensification. This newsletter con-tains two different Alternative plans for consideration by San Bruno residents and businesses. A vast majority of land in the City is devoted to single family neighborhoods, and these areas are not expected to change under the General Plan Update.

However, there are opportunities for reuse and intensification on selected sites identified and evaluated in the Existing Conditions and Planning Issues Report (March 2002). These sites proposed for change constitute only 12 percent of the City's total land area (430 acres of City's total 3.600 acres). Actual changes in land use or intensity at these sites will most likely result from initiatives by property-owners. Changes are expected to occur slowly over time, and buildout projections assume that some designated sites won't change at all within the 20-year General Plan timeframe.

In 2001, an 11-person General Plan Update Committee (GPUC) In 2001, an 11-person Ceneral Plan Update Committee (GPUC) was appointed by the Planning Commission, with GPU council authorization. The GPUC-comprised of residents, business-owners, and Planning Commissioners-is intended to guide the General Plan update process. The GPUC contributed to the identification of issues and opportunities in the Existing Conditions and Planning Issues Report (Mar recommend a Preferred Plan to the Planning City Council

On Monday August 5th, the GPUC will host a co where responses from this newsletter will be out and mail the enclosed response form by Frid on feedback from the community, a Preferred oped. This Preferred Plan will likely reflect a co natives as specific opportunities available sidered. The Preferred Plan will later her orne Use Diagram

GENERAL PLAN UPDATE COMMITTEE (GI

Gary Fleming Robert Georg Ernie Gomes Ed Hoff Emile Hons Peter talilie Mary Lou Johnson, Planning C Judy Rukavina Mark Tobin, Planning Commission Fran White Randy Wong, Chamber of Commerce Please answer the following questions. Provided answers are based on the Alternative plans in the newsletter. More than one box may be checked for any question.

1. Which of the following development concepts do you support for San Bruno?

- Infill housing
- Jobs/housing balance

o Other

Please identify what type of new development you would prefer in the following areas of San Bruno:

2. Downtown

- Multi-family apartments Shopping, restaurants &
- offices
- Mixed housing and retail
- O Other_

3. BART & Caltrain station areas

- Regional shopping (Tanforan)
- Office development
- o Hotels and visitor-serving uses

- Mixed commercial, office & hotel
- Multi-family apartments

4. Bayhill Office Park

O Other

- More office development
- Multi-family apartments
 - Mixed commercial, office &. hotel
 - Mixed housing and retail O Other

5. Montgomery Avenue

- Industrial park
- Mixed commercial, office & hotel

o Other

6. El Camino Real

- Shopping, restaurants & offices
- Auto sales and services
- Mixed housing and retail
- O Other ____

7. Housing Infill Sites

- Single family neighborhoods
- Multi-family apartments
- Mixed single family/open
- space
- o Other

8. Crestmoor Canyon

- o Recreation, with trails and playgrounds
- Open space
- O Other_

Thank you for taking the time to fill out and mail this response form. Your input to the General Plan Update is very important - we are shaping San Bruno's future!

Please fill out and mail this response form by July 19th, Responses will be presented at a GPUC workshop on August 5th.

Please contact the Community Development Department with any questions or concern about the General Plan Update:

Grant Wilson (650) 616-7074 gwilson@ci.sanbruno.ca.us

Do you have any other comments or suggestions for the General Plan Update?

Residential 1.

Community Outreach for the General Plan Effort

- Newsletters
- Community Survey
- Media and Press Releases
- Website Information and Updates
- Community Forums (2)
- Community Interviews
- Planning Commission/City Council Sessions (2)
- Community Workshops
- Public Hearings (PC and City Council)
- Public Hearings (Coastal Commission)

GPOC Discussion: Community Outreach Program

- Best techniques for community outreach
- Best ways to encourage participation
- Best ways to structure the community workshops
- Best ways to achieve consensus
- Best ways to avoid logjams

General Plan Newsletter



How Can I Be Involved?

A general plan is only successful when it reflects the priorities and values of the community. What do you like about the city? What needs improvement? This is your opportunity to say how Pacifica should develop over the next 20 years!

- · Come to the first Community Forum (Community Vision), which will be held on Saturday, April 25, from 11am to 1pm at the Pacifica Community Center, 540 Crespi Drive...
- · Come to the second Community Forum (Ideas and Priorities), which will be held on Saturday, May 30, from 11am to 11pm, location TBD.

POSTAL ROLITE PATRON

PRESORT

STANDARD US POSTAGE

PAID

PERMIT NO. 1

PACIFICA, CA

· Participate in the upcoming community survey. In summer 2009, a survey will be sent to ascertain residents' preferences regarding the future character of Pacifica.

GENERAL PLAN UPDATE PROGRAM City of Pacifica Planning Department 1800 Francisco Boulevard Pacifica, CA 94044 Contact: Elizabeth Claycomb claycombe@ci.pacifica.ca.us or (650) 738-7341

City of Pacifica 170 Santa Maria Avenue Pacifica, CA 94044





⁸ Pacifica GENERAL PLAN UPDATE

PACIFICA LOOKS FORWARD

coast possesses a rich history that encapsulates California's

and acquisition and improvements at Pacifica State Beach; revitalization of Rockaway Beach; and a new wastewater treatment plant which

new opportunities, challenges, and approaches What will the next 20 years hold for Pacifica?

values of the community. We encourage residents, workers, and business owners to participate at all





Share your vision! Help to plan for the future of Pacifica.

COMMUNITY FORUM #1

Pacifica Community Center 540 Crespi Drive Pacifica CA 94044

- · What do you treasure about Pacifica?
- · What would you like to see change?
- What is your vision for Pacifica in 20 years?

COMMUNITY FORUM #2

Ideas and Prioritie Saturday, May 30, from 11am to 1pm Location TBD

- · Key issues
- · Priorities
- · Strategies for achieving vision

CONTACT INFORMATION

For more information, please contact Elizabeth Claycomb, Planning Department, at claycombe@ci.pacifica.ca.us or (650) 738-7341.

GET INVOLVED!

April 2, 2009

Community Forums

- Community Forum 1 Community Vision Pacifica Community Center, or Ingrid B. Lacy Middle School Saturday April 25, 11am – 1pm
- Community Forum 2 Ideas and Priorities
 School or Other Location TBD Saturday May 30, 11am – 1pm







Community Forum Agenda

- Discussion Question #1: Pacifica Today
- What do you like most about Pacifica, and want to preserve as it is today?
- Group discussion to determine the top five items.
- What are key concerns and things you want to change? Be specific about places and locations. Look at the maps and photos on the wall.
- Group discussion to determine the top five items.

Community Forum Agenda

- Discussion Question #2: Pacifica of the Future
- Think about Pacifica 20 years from now, and what top five accomplishments you want to see in Pacifica in 2030. What would be the headline for a feature article about Pacifica 20 years from now?

GPOC Discussion: Community Forum

- Feedback on the community workshop
- Thoughts about attendance and size of venue needed

GPOC Assignments

- Distribute the General Plan newsletter (City will mail them to you.)
- Recruit at least five people to attend the Community Forum on April 25th.
- Raising awareness in the community about the forums and the General Plan process – friends, associations you are part of, co-workers, etc.
- Attend the Community Forums (April 25th and May 30th), and all other community workshops

Next Steps

- April 25th Community Forum
- Second GPOC Meeting April 30th to plan the second community forum
- May 30th Community Forum
- Future Community Workshops
 - Alternatives
 - Draft General Plan Policies
- Planning Commission and City Council Workshops
- Other GPOC Meetings if needed